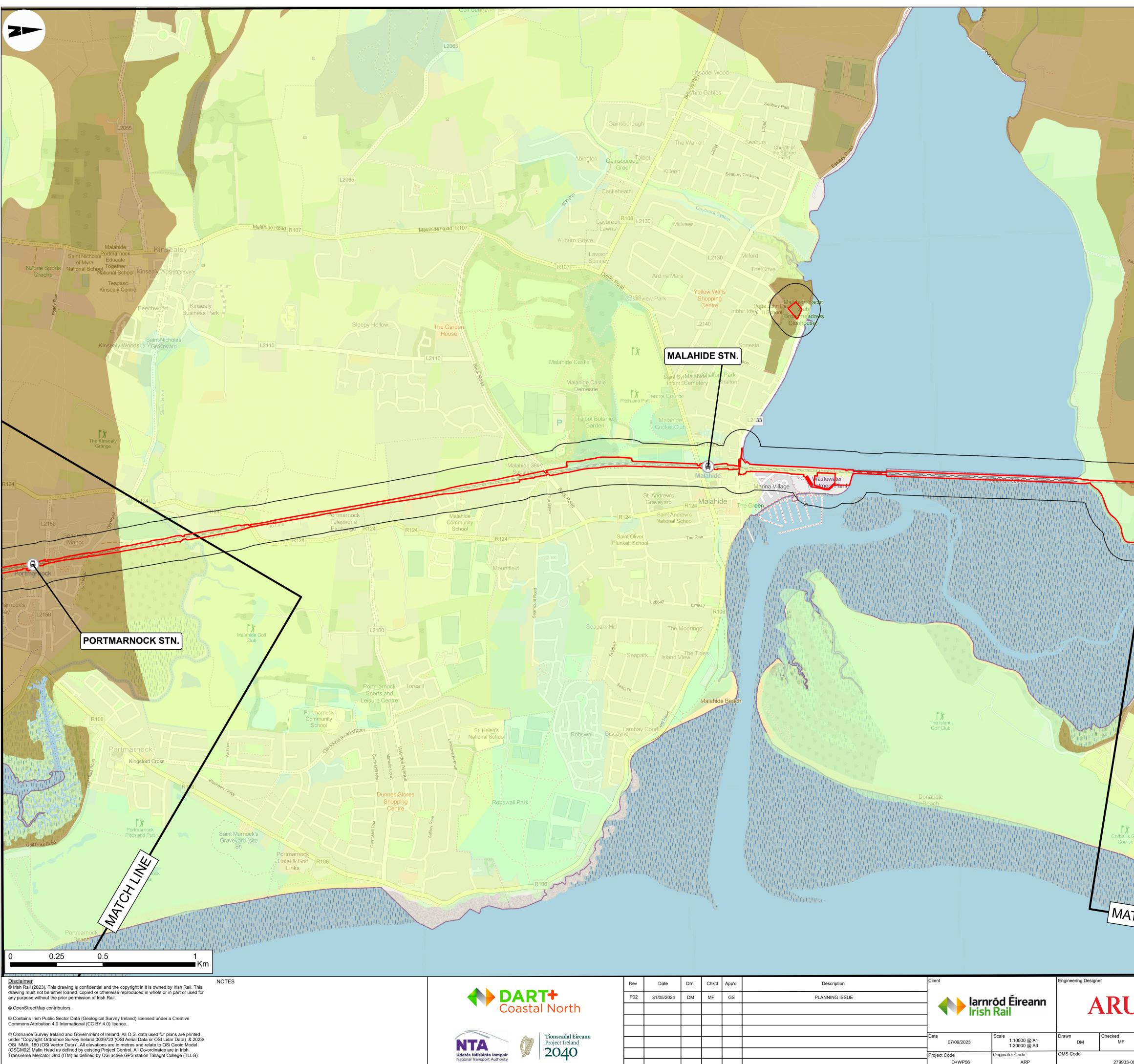
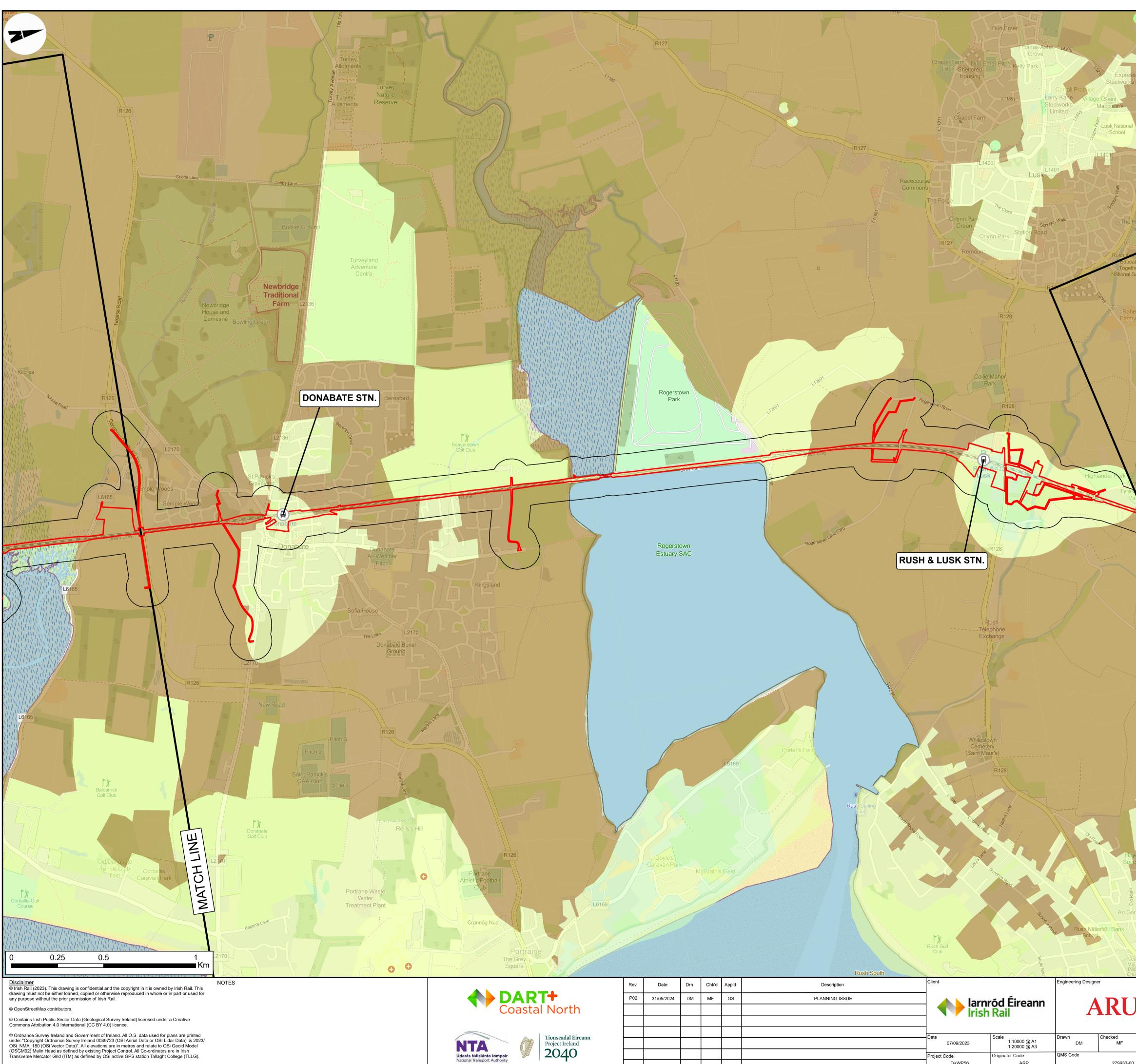




| 1. Contraction of the second and the second s | Prosperous Naas Wbridge Blessington Ballymore Eustace Wicklow Mountains |
|---|---|
| Project Title | |
| Drawing Title | DART+ COASTAL NORTH |
| Approved | HYDROGEOLOGY FIGURE 11.5: GROUNDWATER RECHARGE |
| GS Drawing File Name | P-ZZ-NL-DR-EVGT-100103 Sheet Number Status Rev 9 S4 P02 |



| Abington Gainsto Graybrook Aubourn Grove Lawrson R107 R107 R107 R107 R107 R107 R107 R107 | borough The War Ard na Mara Ard na Mara Castileview Park Ard na Mara Castileview Park Saint SytMala The Mooring St. Andrew's Graveyard Itch and Put Staint Andrew's Cricket Club Itch and Put Staint Andrew's Cricket Club | Seabury Seabury L2130 Ellow Walls Shopping Centre Inbhi 2140 ADE STN. Aldehalfort Park tery Malahide Malahide Beach Malahide Beach | Inor Te cor Prote water and the advector Connorse Te correction of the advector Connorse Te correction of the advector Connorse the | abate ach | | | Contraction Contr | GEND RAILWAY STATIO DOM BUFFER OUNDWATER R | Prove Bray Greystones Wicklow ONS BOUNDARY ECHARGE |
|---|--|---|---|------------------------|------------------------------------|----------------------|--|---|--|
| lorth | RevDateDrnP0231/05/2024DM | Chk'd App'd MF GS | Description PLANNING ISSUE | | ród Éireann I <mark>Rail</mark> | Engineering Designer | | + COASTAL NORTH | |
| | | | | Date 07/09/2023 | | Drawn Checked Appro | | DROGEOLOGY ROUNDWATER RECHAF | GE |
| nscadal Éireann ect Ireland 940 | | | | Project Code D+WP56 | | QMS Code 279933-00 | wing File Name D+WP56-ARP-ZZ-NL-DR-EVGT-100 | 0104 Sheet Number 4 of 9 | Status Rev S4 P02 |





| The Hub Sprint track | <pre>very very very very very very very very</pre> |
|-------------------------|--|
| RUP | Drawing Title |
| cked Approved | HYDROGEOLOGY FIGURE 11.5: GROUNDWATER RECHARGE |
| Approved GS | Drawing File Name Sheet Number Status Rev D+WP56-ARP-77-NI -DR-FVGT-100105 5 of 9 S4 P02 |
| | D+WP56-ARP-ZZ-NL-DR-EVGT-100105 ^{5 of 9} S4 P02 |

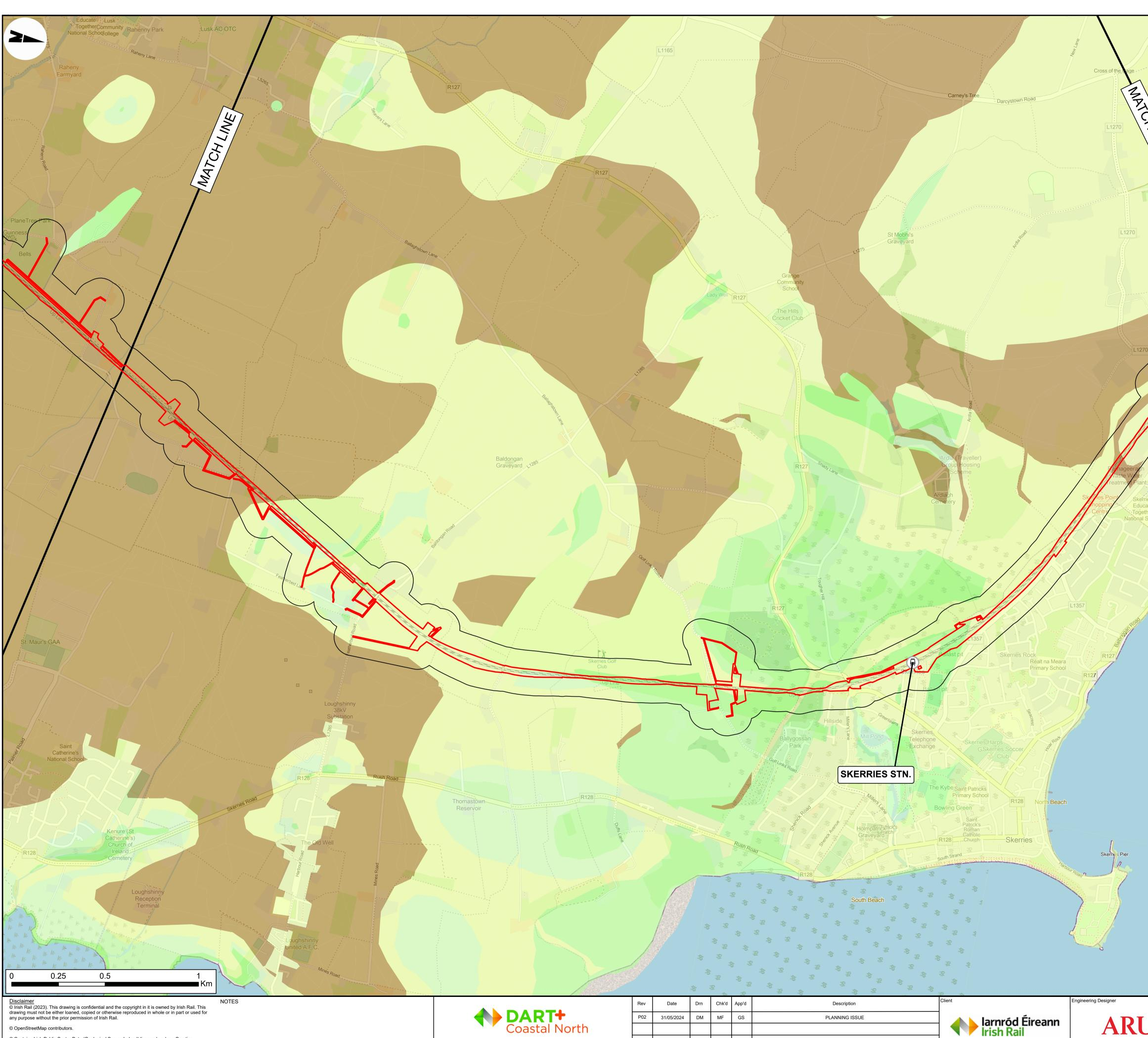
QMS Code

Originator Code

ARP

Project Code

D+WP56



© Contains Irish Public Sector Data (Geological Survey Ireland) licensed under a Creative Commons Attribution 4.0 International (CC BY 4.0) licence.

© Ordnance Survey Ireland and Government of Ireland. All O.S. data used for plans are printed under "Copyright Ordnance Survey Ireland 0039723 (OSI Aerial Data or OSI Lidar Data) & 2023/ OSI_NMA_180 (OSi Vector Data)". All elevations are in metres and relate to OSi Geoid Model (OSGM02) Malin Head as defined by existing Project Control. All Co-ordinates are in Irish Transverse Mercator Grid (ITM) as defined by OSi active GPS station Tallaght College (TLLG).



| | Club Kybe Saint Patricks Primary School Rowling Green Patrick's Roman Catholic Church Skerries South Strand South Strand | cos of Financial Sciences of Financial Scien | A K Hill Norw | Image: Contract of the second of the seco |
|--|---|--|--|---|
| RevDateDrnChk'dApP0231/05/2024DMMFGIIIII | Client Iarnród Éireani Irish Rail | n ARUP | Project Title Drawing Title | |
| | Date Scale 07/09/2023 1:10000 @ A1 1:20000 @ A3 Project Code | Drawn Checked Approved GS QMS Code | FIGURE ⁷ Drawing File Name | HYDROGEOLOGY 11.5: GROUNDWATER RECHARGE Sheet Number Status Rev |
| | D+WP56 ARP | 279933-00 | D+WP56-ARP-ZZ-NL-DR- | |

| | Ba <mark>trothery</mark> Balloriggan Tennie Club | All Weather Pitches | L1125 | |
|--|--|------------------------------|--|--------------------------------|
| J. S. C. | Glebe Park | | | |
| Hervitane | | North County Cricket Club | | |
| | Balrothery Graveyard: | | | |
| | Balrothery | | | |
| | | | | |
| age | Scoil Oili Naofa | oheir a | Whitehart Farm#3 m | P |
| | | L5450 | Whitehart Farm43 m White Hart Road | L5450 |
| | \mathcal{T} | | | Stephenst Industrial E |
| | LU IN | | | |
| T A A A A A A A A A A A A A A A A A A A | Balbriggan Golf Club | Kilsough Reservoir | ilebe North Mill P | Stephenstown BESS |
| MMATCHLIM | | The days | | |
| | | Castl | eland | L1360 |
| Ardgillan Castle and Demesce Garden Walled Garden sery | Barn Wood | 48 m | | Balbridger BAL |
| sery | Bannyvood | Kilse | L5460 | Balbriggar DAL Cricket Club |
| | | Gar | ugh lens Castleland | |
| New Plantation | | 42 m | Saint Theresa's Charlie Me Memorial | R127 Park Hempton S |
| | | | | |
| | | | R127 | t Road |
| | | Skerries Road | Eancourt Heights | |
| | | | mpton Cove | |
| | | | | |
| | | | | |
| | | | | |
| | | | | |
| | | | | |
| | | | | |
| | | | | |
| | | | | |
| | | | | |
| | | | | |
| | | | | |
| | | | | |
| | | | | |
| | | | | |
| | | | | |
| 0 0.25 0.5 | 1 Km NOTES | | | |

© Contains Irish Public Sector Data (Geological Survey Ireland) licensed under a Creative Commons Attribution 4.0 International (CC BY 4.0) licence.

© Ordnance Survey Ireland and Government of Ireland. All O.S. data used for plans are printed under "Copyright Ordnance Survey Ireland 0039723 (OSI Aerial Data or OSI Lidar Data) & 2023/ OSI_NMA_180 (OSi Vector Data)". All elevations are in metres and relate to OSi Geoid Model (OSGM02) Malin Head as defined by existing Project Control. All Co-ordinates are in Irish Transverse Mercator Grid (ITM) as defined by OSi active GPS station Tallaght College (TLLG).



| Rinn In a start water and a start water a st | Image: Construction of the sector of the |
|--|--|
| LINE | |
| | |
| Project Title | DART+ COASTAL NORTH |
| JP Drawing Title | HYDROGEOLOGY |
| Approved GS Drawing File Name D+WP56-ARP-ZZ-NL | -DR-EVGT-100107 Sheet Number Status Rev 7 of 9 S4 P02 |
| | © Arup |



Disclaimer © Irish Raii (2023). This drawing is confidential and the copyright in it is owned by Irish Rail. This drawing must not be either loaned, copied or otherwise reproduced in whole or in part or used for any purpose without the prior permission of Irish Rail.

© OpenStreetMap contributors. © Contains Irish Public Sector Data (Geological Survey Ireland) licensed under a Creative Commons Attribution 4.0 International (CC BY 4.0) licence.

© Ordnance Survey Ireland and Government of Ireland. All O.S. data used for plans are printed under "Copyright Ordnance Survey Ireland 0039723 (OSI Aerial Data or OSI Lidar Data) & 2023/ OSI_NMA_180 (OSi Vector Data)". All elevations are in metres and relate to OSi Geoid Model (OSGM02) Malin Head as defined by existing Project Control. All Co-ordinates are in Irish Transverse Mercator Grid (ITM) as defined by OSi active GPS station Tallaght College (TLLG).



| | Rational School | R150 |
|--|-----------------|--------------|
| | | Intervention |
| | | |

| | | | | | | | Pich & Put | | | | | | Ring of Guillion AONE Carrickmacross scourt Ardee Dund Scourt Navan Nava Nava | Vicklow Mountains National Park Aughrim Aughri | NS BOUND/ CHARG | E |
|---|------------|--------------------|-----------|-------------|-------------|------------|------------|----|--|----------------------|----------|---------------|---|--|-----------------------|------------|
| | | | · · · · · | | | | | CE | | Engineerin- Desi- | | | | | | |
| | Rev P02 | Date 31/05/2024 | Drn DM | Chk'd MF | App'd GS | Descriptio | | | nród Éireann | Engineering Designer | I I D | Project Title | DART+ COASTAL NO | RTH | | |
| , orth | | | | | | | | | nród Éireann h <mark>Rail</mark> | | UP | Drawing Title | DART+ COASTAL NO HYDROGEOLO 11.5: GROUNDWAT | GY |) E | |
| orth scadal Éireann ct Ireland D40 | | | | | | | | | Scale 1:10000 @ A1 1:20000 @ A3 Originator Code | | Approved | Drawing Title | HYDROGEOLO 11.5: GROUNDWAT | GY | | Rev P02 |

